

# 94,000+ Royalty-Free Maps

Digital media by:



# AtoZ Map Library

AtoZ Map Library remains without peer as the most comprehensive map resource database available on the market today.

Edward G. Hinkelman CEO/Publisher World Trade Press

## **Features**

- 94,000+ Royalty-Free Maps
- Most maps are optimized for 8½" x 11" printing
- Outline maps for world, regions, countries, and US states
- Teaching tools include geography lesson plans and crossword puzzles
- Antique map collection
- Modern map collection
- Scientific and environmental maps
- Full maintenance, ongoing development, and hosting

## Benefits

- One-Stop Shop. The world's most comprehensive collection of map images in one place.
- > Royalty-Free Images. No usage fees for non-commercial purposes.
- Academic Libraries. Extensive archive of scientific maps, major historic collections, and US and foreign government map collections.
- Public Libraries. Foundational database for students, home schoolers, teachers, and local patrons.
- **K-12.** Lesson plans, outline maps, games, puzzles, and other teaching tools for classroom use and student reports.

# Royalty-Free Images

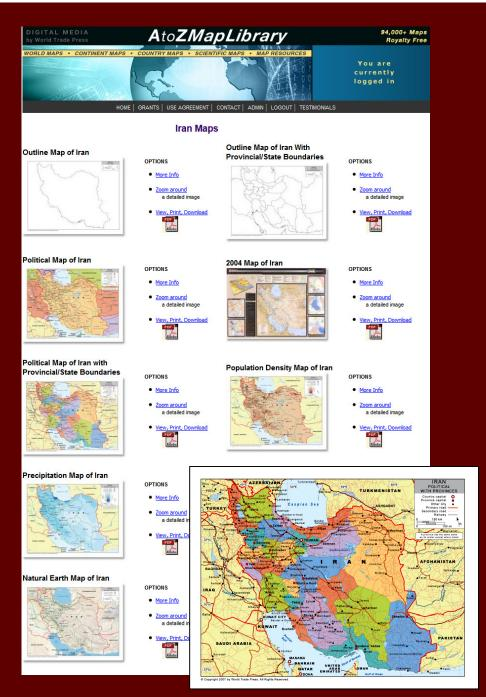
- > All maps, flag images, and illustrations are royalty-free.
- Students, teachers, administrators, and library patrons may use images freely in non-commercial applications.
- Most maps available for download in three formats (jpg, tiff, and PDF).



## Multiple Databases In One Product

- Modern Map Collection
- Antique Map Collection
- Scientific Map Collection
- USGS Map Collection

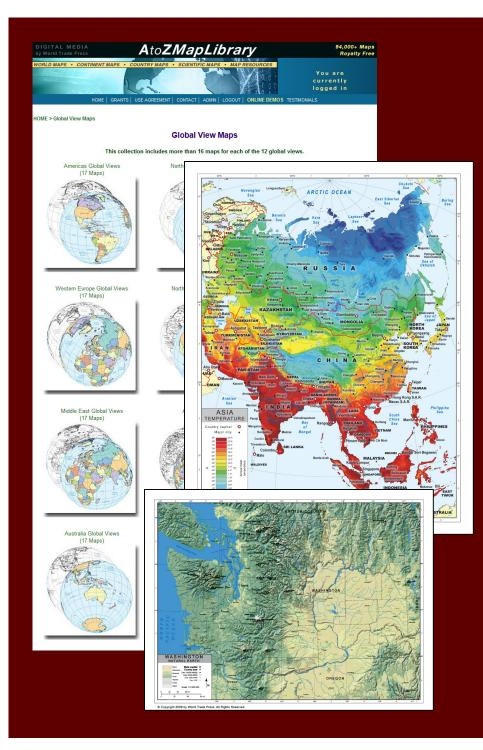
- Educational Teaching Tools
- > Flags of the World
- Visual Glossaries
- GIS Data



## Modern Map Collections

## **Major Categories**

- World Maps
- Global View Maps
- Regional Maps
- Continent Maps
- Country Maps
- US State Maps



## Modern Map Collections

## **Sub Categories**

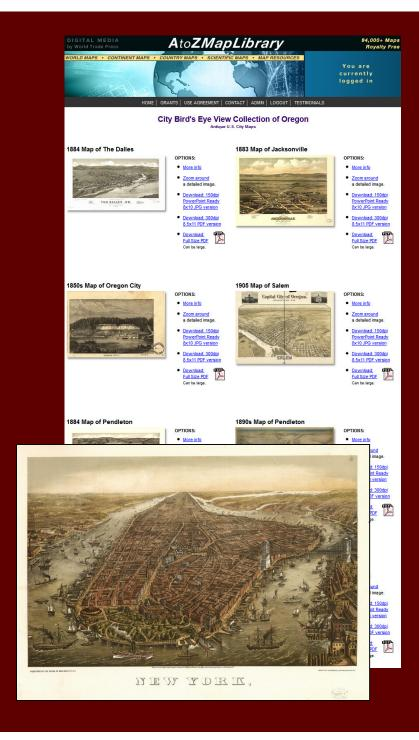
- Outline
- Outline with Fill
- Political
- Physical
- Natural Earth
- Population
- Mean Temperature
- Annual Precipitation



## **Antique Map Collections**

- World Antique Maps
- Regional Antique Maps
- Country Antique Maps
- US State Antique Maps
- Historic Cities Maps
- Holy Land Maps






## **Antique Map Collections**

## **US Library of Congress**

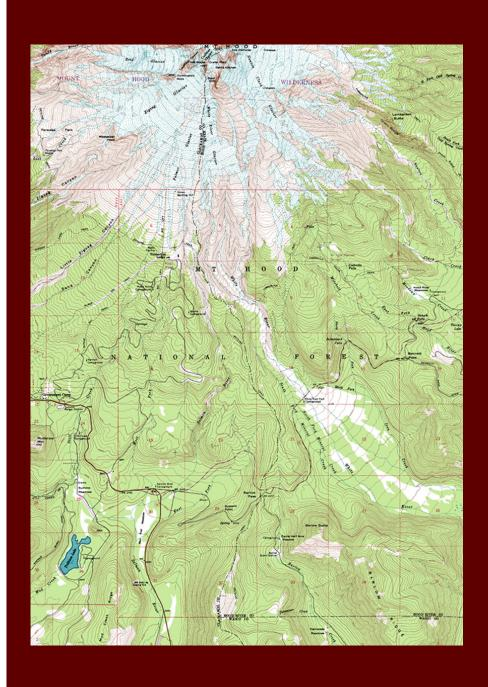
- City Antique Panoramic
- Cities and Towns
- Conservation & Environment
- Cultural Landscapes
- Discovery & Exploration
- Military Battles
- > Transportation





## Scientific Maps

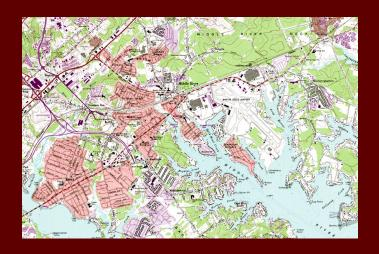
- > NASA
  - Earth Observatory
  - Global Montage
  - Global View Maps
  - Climate Maps
  - Sea Level Viewer
- USGS (US Geological Survey)
- NOAA
   (National Oceanographic and Atmospheric Administration)

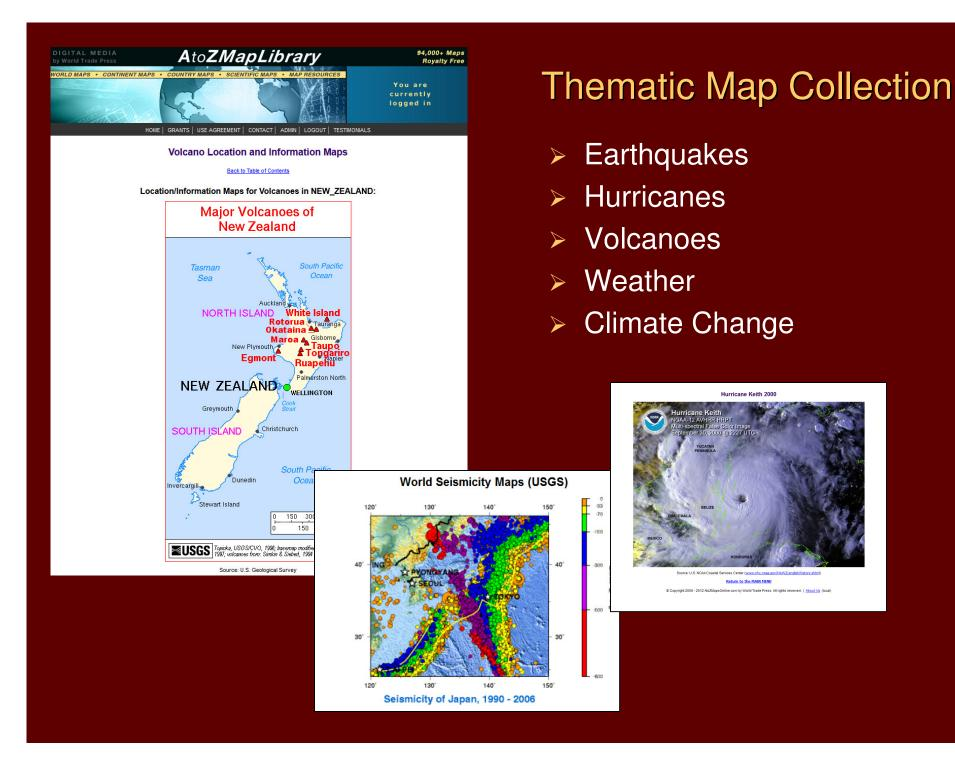


## Topographic Maps

## **USGS** Collection

- Geology & Topography
- Topographic Maps of US
  - Zoom features
  - Downloadable maps available in multiple formats







Home > Country Flags > South Africa

#### South Africa Flags & Images

#### Flag of South Africa



- DOWNLOAD OPTIONS: Recommended for web use or thumbnail-sized print 2. TIFF 300 dpi image.
- Recommended for letter sized print PDF Vector image. Recommended for

#### Waving Flag of South Africa



#### DOWNLOAD OPTIONS:

oversized print

- JPG 96dpi image. Recommended for web use or thumbnail-sized print
- TIFF 300 dpi image. Recommended for lette sized print
- PDF Vector image. Recommended for oversized print

#### Flag of South Africa Button #3



- DOWNLOAD OPTIONS: JPG 96dpi image. Recommended for web use
- or thumbnail-sized print 2. TIFF 300 dpi image. sized print
- PDF Vector image. Recommended for oversized print

#### Flag of South Africa Button #2



#### DOWNLOAD OPTIONS:

- JPG 96dpi image. Recommended for web use or thumbnail-sized print TIFE 300 dpi image. Recommended for lette
- sized print Recommended for oversized print

#### Flag of South Africa in Country Shape #1



- DOWNLOAD OPTIONS: JPG 96dpi image. Recommended for web use or thumbnail-sized print
- TIFF 300 dpi image. Recommended for lette sized print
- PDF Vector image. Recommended for oversized print

#### Flag of South Africa on Flagpole



- DOWNLOAD OPTIONS:
- Recommended for web use or thumbnail-sized print 2. TIFF 300 dpi image. Recommended for lette sized print
- PDF Vector image oversized print

#### Waving Flag of South Africa on Flagpole



- DOWNLOAD OPTIONS: 1. JPG 96dpi image. Recommended for web use or thumbnail-sized print
- TIFF 300 dpi image. Recommended for lette sized print
- PDF Vector image oversized print

#### Flag of South Africa Button #1



- DOWNLOAD OPTIONS: JPG 96dpi image.
- Recommended for web use or thumbnail-sized print
- TIFF 300 dpi image. sized print
- PDF Vector image Recommended for oversized print

#### Flag of South Africa Ball



#### DOWNLOAD OPTIONS: 1. JPG 96dpi image.

- Recommended for web use or thumbnail-sized print 2. TIFF 300 dpi image.
- Recommended for lette sized print
- PDF Vector image Recommended for oversized print

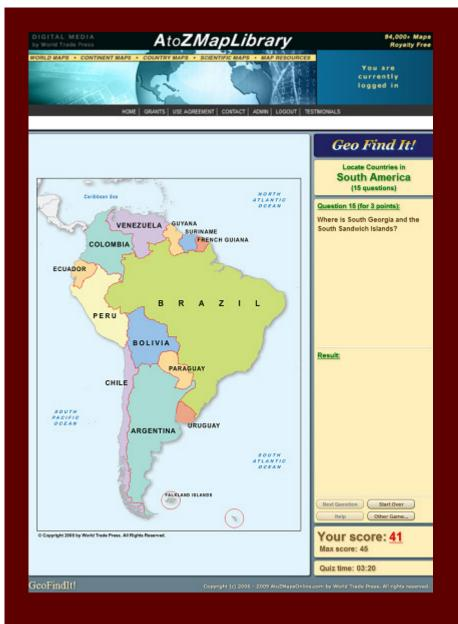
#### Flag of South Africa in Country Shape #2



- DOWNLOAD OPTIONS: 1. JPG 96dpi image.
- Recommended for web use or thumbnail-sized print
- TIFF 300 dpi image Recommended for lette sized print
- PDF Vector image Recommended for oversized print

## Flags of the World

- Country Flags & Images
- International Organizations
- Australian State & Territory
- Brazilian State & District
- Canadian Province & Territory
- French Regional
- German State
- Italian Regional
- Japanese Prefecture
- US State Flags & Images



## Extensive Teaching Tools

- GeoFindIt Geography Games
- Lesson Plans
- Country Crossword Puzzles
- US State Crossword Puzzles
- Geography Databases
- National Geography Standards
- Outline maps optimized for 8½" x 11" printing
- Visual Glossaries



**Isthmus -** Narrow strip of land located between two bodies of water, connecting two larger land areas.



**Oasis -** A fertile area in an arid region, usually because the water table is locally close to the surface.

## Visual Glossaries

- NASA Earth Observatory
- Volcanology
- Weather
- Cartography
- Climate Change
- Earthquake
- Environmental
- Geography
- GIS (Geographic Information Systems)
- Map Projections

### **Product Maintenance**

- Comprehensive updates annually
- Development staff includes:
  - Project manager
  - Researchers, writers, editors
  - Graphic artists, photo editors
  - Database administrators



# View Reports View Reports View Stats reports based on different parameters. Select Report Search Parameters Date between and me

## **Usage Statistics**

Generate reports tracking the number of users and page loads for your subscription, sorted by date.




## **General Terms**

- Access through:
  - Library card
  - User name and password
  - > IP authentication
- Compatible with web proxies
- Unlimited usage and remote access at no extra charge
- Images are royalty-free for non-commercial use



- Company founded in 1993
- World leader in cartographic and country databases
- Long-term relationships with corporations, government agencies, academic institutions, and libraries worldwide
- More than 1,500 hosted content solutions in place





800 Lindberg Lane, Suite 190 Petaluma, CA 94952 USA +1 (707) 778-1124

+1 (800) 833-8586

www.WorldTradePress.com sales@worldtradepress.com

www.AtoZMapsOnline.com